



Popularly known as the 'Land of the Dawn-lit-Mountains', Arunachal Pradesh is nestled in the farthest corner of India's northeast, where the clouds kiss the lofty peaks & the rivers whisper ancient tales. The land of serene beauty & untold wonders unfolds like a living tapestry woven with emerald forests, rushing streams, & towering mountains that seem to touch the sky. In the early morning, the sun rises with a gentle kiss, bathing the landscape in golden hues & illuminating the snow-capped peaks of the Eastern Himalayas. The crisp & pure air carries the scent of pine & rhododendrons, inviting travellers to breathe deeply & take in the tranquil symphony of nature.

Its rich cultural mosaic is woven from a blend of indigenous tribes, each with unique customs, dances, & languages. It is dotted with innumerable historical monuments & archaeological remains, which bear testimony to its rich cultural heritage.

As the sun dips behind the hills, the sky transforms into a mesmerizing canvas of stars, an endless galaxy stretching above the serene silence of the land. Arunachal Pradesh is an experience, a journey into the heart of nature's untouched splendour, where the spirit of adventure & serenity coexist in perfect harmony.



Femina Miss India is India's credible & most sought-after beauty pageant, owned & operated under the aegis of Times Group. It offers a platform for young women to showcase their talents, gain diverse career opportunities, & represent India in international competitions like Miss World. Over the last 60 years, the institution has become the most significant & longest-running pageant annually. The pageant celebrates beauty, intellect, skill, & empowerment, with winners serving as inspirational role models who enhance India's soft power on the global stage. The pageants encourage participants to voice their dreams, engage in social causes, & pursue careers across various fields, including acting, fashion, media, & politics.

It has played an instrumental role in shaping India's beauty & fashion landscape & has launched iconic talents to the entertainment ecosystem, such as Priyanka Chopra, Aishwarya Rai, & Sushmita Sen, among many others. With over 30 international winners & runner-up titles across various global pageants, India is among the few Asian countries to have secured the most titles in the international beauty pageant leaderboard.









"Rise & Shine" tastefully fuses the breathtaking beauty of Arunachal Pradesh,
India's first dawn-lit state, with the graceful exuberance of Femina Miss India
winners through a visual story captured in this calendar, featuring 13
exquisite images. Each month showcases Arunachal's scenic topography &
landscape - its majestic mountains, lush valleys, & serene rivers, intensified
by the elegance of Miss India queens.

"Rise" symbolizes Arunachal's periodic embrace of the sun, while "Shine" underscores the glowing achievements of Femina Miss India queens.

"Rise & Shine" is a tribute to Arunachal's rich treasury of beauty, culture, & India's luminous & promising future.









"Not all those who wander are lost." – J.R.R. Tolkien

SUN	MON	TUE	WED	тни	FRI	SAT	- PTSE
			1	2	3	4	SHINE
5	6	7	8	9	10	11	JAN
12	13	<u>14</u>	15	16	17	18	
19	20	21	22	23	24	25	
<u>26</u>	27	28	29	30	31		



Matu Waterfall, Anini

Distance from Itanagar: 600 kms (14 hrs drive approx.)

Nearest Airport: Tezu 315 kms. (10 hrs drive approx.)

Nearest Railway Station: New Tinsukia- 350 kms. (10 hrs drive appox.)

Nearest Helipad: Anini 30 kms. (1 hr drive approx.) Temperature:

Summer (March to June)

8°C to 25°C

Monsoon (July to September) 12°C to 25°C

Winter (October to February) -4°C to 17°C

Gazetted holidays

1st January New Year Day 14th January Makar Sankranti 26th January Republic Day

Restricted holidays

6th January Guru Gobind Singh's Birthday

14th January Pongal / Magha Bihu / Hazarat Ali's Birthday

Local holidays

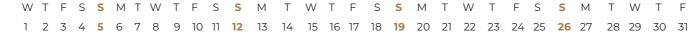
6th January Si-Donyi 11th January Sarok



The Matu Waterfall is one of the tallest waterfalls in the region, offering sweeping views of the Himalayan mountains, lush valleys, & verdant forests, a paradise for nature lovers & photographers alike.

Designer: Pankaj & Nidhi









📵 @arunachaltsm 🚹 Arunachal Tourism 🔞 www.arunachaltourism.com

"The journey of a thousand miles begins with a single step." - Lao Tzu

SUN	MON	TUE	WED	THU	FRI	SAT	RISE
						1	SSH'
2	3	4	5	6	7	8	FE
9	10	11	12	13	14	<u>15</u>	
<u>16</u>	17	18	19	20	21	22	
23	24	25	26	27	28		



Shekar, Mechukha

Distance from Itanagar: 480 kms. (13 hrs drive approx.) Summer (March to May)

Nearest Airport: Dibrugarh 400 kms. (11 hrs drive approx.)

Nearest Railway Station: Murkong Salek - 350 kms. (9 hrs drive approx.)

Nearest Helipad: Mechukha 10 kms. (40 mins drive approx.)

Temperature: 8°C to 22°C

Monsoon (June to September) 9°C to 27°C

Winter (October to February) -4°C to 15°C

Gazetted holidays

20th February Statehood Day

Restricted holidays

2nd February Basant Panchami 12th February Guru Ravidas's Birthday 15th February Ali Aye Ligang 19th February Shivaji Jayanti 23rd February Swami Dayananda Saraswati's birthday

26th February Maha Shivaratri

Local holidays

1st February 2nd February 6th February 14th February

15th February 16th February

Reh Donggin Boori-Boot Yullo Shapwang Yaung Manawpoi


Tam Ladu Oriah 26th February Nyokum



Celebrate the vibrant Buddhist festival of Losar in Shekar, Mechukha, where mesmerizing masked dances, known as Cham, are performed by monks & locals. This age-old tradition serves as a ritual to ward off evil spirits & invite good fortune.

Featuring: Strela Thounaojam Luwang Designer: Harsh Vardhan Jalan











"Take only memories, leave only footprints." - Chief Seattle

SUN	MON	TUE	WED	тни	FRI	SAT	RISE
						1	SHIN
2	3	4	5	6	7	8	MAF
9	10	11	12	13	14	15	
16	17	18	19	20	21	22	
23	24	25	26	27	28	29	
30	31						



Alinye Village, Anini

Distance from Itanagar: 566 kms. (14 hrs drive approx.)

Nearest Airport: Tezu 300 kms. (8 hrs drive approx.)

Nearest Railway Station: New Tinsukia - 345 kms. (9 hrs drive approx.)

Nearest Helipad: Anini 16 kms. (40 mins drive approx.) Temperature: Summer (March to June) 8°C to 25°C

Monsoon (July to September) 12°C to 25°C

Winter (October to February) -4°C to 17°C

Gazetted holidays

14th March Holi 31st March Id-ul-Fitr

Restricted holidays

13th March Holika Dahan 14th March Dolyatra 28th March Jamat-Ul-Vida

30th March Chaitra Sukladi/ Gudi Padava/ Ugadi/ Cheti Chand

Local holidays

7th March Unying-Aaran



Alinye Village stands as the last inhabited settlement before the vast, untamed wilderness of the Himalayas. A gateway to unexplored lands, this village offers travelers a rare glimpse into the serene life.

Featuring: Shreya Poonja Designer: Pankaj Nidhi











@@arunachaltsm f Arunachal Tourism @ www.arunachaltourism.com

"Travelling – it leaves you speechless, then turns you into a storyteller." – Ibn Battuta

SUN	MON	TUE	WED	THU	FRI	SAT
		1	2	3	4	5
6	7	8	9	10	11	12
13	<u>14</u>	<u>15</u>	16	17	18	19
20	21	22	23	24	25	26
27	28	29	30			







Jho-Nga-Tser Lake, (Sungester Lake) Opposite View, Tawang

Distance from Itanagar:

475 kms. (12 hrs drive approx.)

Nearest Airport: Tezpur 350 kms. (9 hrs drive approx.)

Nearest Railway Station:

Rangapara - 350 kms. (9 hrs drive approx.)

Nearest Helipad: Tawang 40 kms. (2 hrs drive approx.)

Temperature Summer (March to June) 8°C to 25°C

Monsoon (July to September) 12°C to 25°C

Winter (October to February) -5°C to 10°C

Gazetted holidays

15th April Bohag Bihu 18th April Good Friday

Restricted holidays

20th April

6th April Ram Navami 10th April Mahavir Jayanti 13th April Vaisakhi / Vishu 14th April Mesadi (Tamil New Year Day) 15th April Vaisakhadi (Bengal)

Easter Sunday

Local holidays

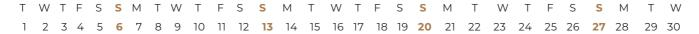
5th April Mopin
11th April Pongtu
14th April Sangken
15th April Longte
25th April Moh-Mol/
Gumkum-Gumpa



At a breathtaking altitude flanked by valleys, Sungester Lake, famously known as Madhuri Lake, is one of India's highest lakes; & it was formed by a flash flood that occurred after an earthquake in 1950. It is believed by the locals to possess healing powers.

Featuring: Aayushi Dholakia Designer: Namrata Joshipura











"We travel not to escape life, but for life not to escape us." - Anonymous

SUN	MON	TUE	WED	THU	FRI	SAT	RISE
				1	2	3	SHINE
4	5	6	7	8	9	10	MAY
11	12	13	14	15	16	17	
18	19	20	21	22	23	24	
25	26	27	28	29	30	31	



Tokshita Resort, Namsai

Distance from Itanagar: 320 kms. (7 hrs drive approx.)

Nearest Airport: Dibrugarh 137 kms. (3 hrs drive approx.)

Nearest Railway Station: New Tinsukia - 100 km. (2 hrs drive approx.)

Nearest Helipad: Namsai 30 kms. (40 mins drive approx.)

Temperature: Summer (March to June): 27°C to 38°C

Monsoon (July to September): 27°C to 38°C

Winter (October to February): 8°C to 20°C

Gazetted holidays

12th May Buddha Purnima

Restricted holidays

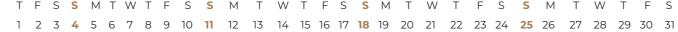
9th May Guru Rabindranath's Birthday



Namsai serves local specialities like Khao Piak Sen (rice noodle soup) and Khao Soi (curried noodle soup), an authentic taste of the region's rich flavours & traditions

Featuring: Rekha Pandey
Designer: Karleo









"Travel far enough, you meet yourself." - David Mitchell

SUN	MON	TUE	WED	THU	FRI	SAT	RISE
1	2	3	4	5	6	7	SHINE
8	9	10	11	12	13	14	JUN
15	16	17	18	19	20	21	
22	23	24	25	26	27	28	
29	30						



Seeh Lake, Ziro

Distance from Itanagar: 110 kms. (3 hrs drive approx.)

Nearest Airport: Itanagar 130 kms. (3 hrs drive approx.)

Nearest Railway Station: Naharlagun - 100 kms. (2 hrs drive approx.)

Nearest Helipad: Ziro 5 kms. (10 mins drive approx.) Temperature: Summer (March to June) 20° to 30°

Monsoon (July to September) 15°C to 25°C

Winter (October to February) 0°C to 15°C

Restricted holidays

7th June Id-ul-Zuha (Bakrid) 27th June Rath Yatra



Seeh Lake is a serene escape amid lush greenery, offering cool boat rides, leisurely lakeside walks among pine trees, and thrilling ziplining adventures for nature and adventure lovers alike.

Featuring: Aayushi Dholakia (L), Shreya Poonja (C), Rekha Pandey (R) Designer: Namrata Joshipura









"In the middle of every difficulty lies opportunity." - Albert Einstein

SUN	MON	TUE	WED	THU	FRI	SAT	RISE
		1	2	3	4	5	SHINE
6	7	8	9	10	11	12	JUL
13	14	15	16	17	18	19	
20	21	22	23	24	25	26	
27	28	29	30	31			



Chigu Valley, Anini

Distance from Itanagar: 600 kms. (15 hrs drive approx.)

Nearest Airport: Tezu 330 kms. (9 hrs drive approx.)

Nearest Railway Station: New Tinsukia - 400 kms. (10 hrs drive approx)

Nearest Helipad: Anini 50 kms. (90 mins drive approx.) Temperature: Summer (March to June) 8°C to 25°C

Monsoon (July to September) 12°C to 25°C

Winter (October to February) -4°C to 17°C

Restricted holidays

6th July Muharram

Local holidays

5th July Dree



Chigu Valley is known for its scenic campsites & the beautifully crafted textiles made by the local tribe, showcasing their unique traditions & skills.

Featuring: Shreya Poonja (L), Nandini Gupta (C), Strela Thounaojam Luwang (R)
Designers: Harsh Vardhan Jalan (L & R), DL Maya (C)







@ @arunachaltsm f Arunachal Tourism @ www.arunachaltourism.com

"Travel is the only thing you buy that makes you richer." - Anonymous

SUN	MON	TUE	WED	THU	FRI	SAT	DICT
					1	2	RISE
3	4	5	6	7	8	9	AIIC
10	11	12	13	14	<u>15</u>	16	
17	18	19	20	21	22	23	
24	25	26	27	28	29	30	
31							



Tsokarpu, Mechukha

Distance from Itanagar: 485 kms. (13 hrs drive approx.)

Nearest Airport: Dibrugarh 500 kms. (14 hrs drive approx.)

Nearest Railway Station: Murkong Salek - 350 kms. (10 hrs drive approx.)

Nearest Helipad: Mechukha 10 kms. (45 mins drive approx.)

Temperature: Summer (March to May) 8°C to 22°C

Monsoon (June to September) 9°C to 27°C

Winter (October to February) -4°C to 15°C

Gazetted holidays

15th August Independence Day

Restricted holidays

9th August Raksha Bandhan 15th August Parsi New Year Day /

Nauraj / Janmashtami (Smarta)

16th August Janmashtami

27th August Vinayaka Chaturthi/ Ganesh Chaturthi



Tsokarpu offers breathtaking 360-degree views of the majestic Himalayas. A must-visit destination for adventure enthusiasts and nature lovers, it promises unforgettable scenery and a truly mesmerizing experience.

Featuring: Tadu Lunia (L), Strela Thounaojam Luwang (R)
Designer: Nikita Mhaisalkar











"The best journeys in life are those that answer questions you never thought to ask." - Rick Ridgeway

SUN	MON	TUE	WED	THU	FRI	SAT	RIS
	1	2	3	4	5	6	83
7	8	9	10	11	12	13	S
14	15	16	17	18	19	20	
21	22	23	24	25	26	27	
28	29	30					







Mawu Ando Falls, Anini

Distance from Itanagar:

600 kms. (15 hrs drive approx.)

Nearest Airport: Tezu 330 kms. (9 hrs drive approx.)

Nearest Railway Station:

New Tinsukia - 400 kms. (10 hrs drive approx.)

Nearest Helipad: Anini 50 kms. (90 mins drive approx.) Temperature:

Summer (March to June) 8°C to 25°C

Monsoon (July to September) 12°C to 25°C

Winter (October to February) -4°C to 17°C

Restricted holidays

5th September Onam or Thiru Onam Day/

Milad-Un-Nabi or Id-E-Milad

29th September Dusshera (Saptami) 30th September Dusshera (Mahashtami)

Local holidays

1st September Solung

10th September Pham-Kho-Sowai 24th September Ke-Meh-Ha



Mawu Ando Falls offers a serene escape with cascading waters & rare birds.

A scenic 20-minute trek leads to this peaceful haven, perfect for wildlife lovers & nature enthusiasts.

Featuring: Nikita Porwal Designer: Saisha Shinde











"Wherever you go, go with all your heart." - Confucius

SUN	MON	TUE	WED	THU	FRI	SAT	RISE
			1	2	3	4	SHINE
5	6	7	8	9	10	11	OCT
12	13	14	15	16	17	18	
19	<u>20</u>	21	22	23	24	25	
26	27	28	29	30	31		



Tso Kyo Lake, Tawang

Distance from Itanagar: 475 kms. (12 hrs drive approx.)

Nearest Airport: Tezpur 350 kms. (9 hrs drive approx.)

Nearest Railway Station: Rangapara - 340 kms. (9 hrs drive approx.)

Nearest Helipad: Tawang 30 kms. (90 mins drive approx.) Temperature

Summer (March to June) 8°C to 25°C

Monsoon (July to September) 12°C to 25°C

Winter (October to February) -5°C to 10°C

Gazetted holidays

1st October Dussehra(Mahanavmi)
2nd October Dussehra/ Gandhi Jayanti

20th October Diwali

Restricted holidays

7th October Maharishi Valmiki's Birthday 10th October Karaka Chaturthi (Karva Chouth)

20th October Naraka Chaturdasi 22nd October Govardhan Puja 23rd October Bhai Duj

28th October Pratihar Shashthi (Chhat Puja)

Local holidays

15th October Chindang



Tso Kyo Lake, a stunning glacial lake, changes colours & levels with the seasons. Freezing in winter & thawing by summer, its shifting hues create a magical spectacle in the surrounding breathtaking landscape.

Featuring: Nandini Gupta (L), Nikita Porwal (R)
Designer: Abhishek Sharma





@ @arunachaltsm Arunachal Tourism www.arunachaltourism.com

"Stand tall like a tree, grounded in strength, yet reaching fearlessly for the skies." - Rumi

SUN	MON	TUE	WED	THU	FRI	SAT	RISE
						1	SHINE
2	3	4	5	6	7	8	NOV
9	10	11	12	13	14	15	
16	17	18	19	20	21	22	
23	24	25	26	27	28	29	
30							



Dri River, Anini

Distance from Itanagar: 540 kms. (13 hrs drive approx.)

Nearest Airport: Tezu 330 kms. 9 hrs approx.)

Nearest Railway Station: New Tinsukia - 315 kms. (8 hrs drive approx.)

Nearest Helipad: Anini 10 kms. (30 mins drive approx.) Temperature: Summer (March to June) 8°C to 25°C

Monsoon (July to September) 12°C to 25°C

Winter (October to February) -4°C to 17°C

Gazetted holidays

5th November Guru Nanak's Birthday

Restricted holidays

24th November Guru Teg Bahadur's Martyrdom Day

Local holidays

15th November Nyethrii-Dow 25th November Chalo-Loku



Set in the Himalayas, the Dri River hosts the sacred Golden Mahseer, a shimmering fish attracting global anglers. As a catch-&-release species, it helps preserve this ancient treasure.

Featuring: Tadu Lunia Designer: Abhishek Sharma









@ @arunachaltsm f Arunachal Tourism @ www.arunachaltourism.com

"As you start to walk on the way, the way appears." - Rumi

SUN	MON	TUE	WED	THU	FRI	SAT	RISE
	1	2	3	4	5	6	SSHINE ———
7	8	9	10	11	12	13	DEC
14	15	16	17	18	19	20	
21	22	23	24	25	26	27	
28	29	30	31				



Lamang

Distance from Itanagar: 520 kms. (15 hrs drive approx.)

Nearest Airport: Dibrugarh 420 kms. (13 hrs approx.)

Nearest Railway Station: New Tinsukia - 450 kms. (14 hrs drive approx.)

Nearest Helipad: Mechukha 40 kms. (2 hrs drive approx.)

Temperature: Summer (March to May) 8°C to 22°C

Monsoon (June to September) 9°C to 27°C

Winter (October to February) -4°C to 15°C

Gazetted holidays

1st December Indigenous Faith Day 25th December Christmas day

Restricted holidays

24th December Christmas Eve 26th December Lengri Niiki Sii Donyi Polo Yullo

Local holidays

5th December Podi-Barbi



Lamang is known for its scenic beauty, especially when it snows & transforms into a winter wonderland. The picturesque location blends natural beauty, tranquillity, & awe-inspiring scenery.

Featuring: Nikita Porwal Designer: Abhishek Sharma





@@arunachaltsm (Arunachal Tourism @ www.arunachaltourism.com

"Keep your face always toward the sunshine and shadows will fall behind you." - Walt Whitman

SUN	MON	TUE	WED	THU	FRI	SAT	RISE
				1	2	3	SHINE —
4	5	6	7	8	9	10	JAN
11	12	13	14	15	16	17	
18	19	20	21	22	23	24	
25	26	27	28	29	30	31	



Mawu Forest, Anini

Distance from Itanagar: 600 kms. (15 hrs drive approx.)

Nearest Airport: Tezu 330 kms. (9 hrs drive approx.)

Nearest Railway Station: New Tinsukia - 400 kms. (10 hrs drive approx.)

Nearest Helipad: Anini 50 kms. (90 mins drive approx.) Temperature: Summer (March to June)

8°C to 25°C

Monsoon (July to September) 12°C to 25°C

Winter (October to February)

-4°C to 17°C


Gazetted holidays

1st January New Year Day 14th January Makar Sankranti 26th January Republic Day

Restricted holidays

Guru Gobind Singh's Birthday 6th January

14th January Pongal / Magha Bihu / Hazarat Ali's Birthday



The trail through Mawu Forest to Mawu Aando Waterfalls is a hidden gem filled with lush greenery, vibrant birdlife, serene streams, & exotic flora, offering a peaceful trekking experience & breathtaking views.

Featuring: Strela Thounaojam Luwang Designer: DL Maya





CALENDAR 2026

4 5	M 5	Т		JANUARY FEBRUARY						MARCH								APRIL									
	5		W	Т	F	S	S	М	Т	W	Т	F	S	S	М	Т	W	Т	F	S	S	М	Т	W	Т	F	S
	5			1	2	3	1	2	3	4	5	6	7	1	2	3	4	5	6	7				1	2	3	4
11 7		6	7	8	9	10	8	9	10	11	12	13	14	8	9	10	11	12	13	14	5	6	7	8	9	10	11
	12	13	14	15	16	17	15	16	17	18	19	20	21	15	16	17	18	19	20	21	12	13	14	15	16	17	18
18 1	19	20	21	22	23	24	22	23	24	25	26	27	28	22	23	24	25	26	27	28	19	20	21	22	23	24	25
25 2	26	27	28	29	30	31								29	30	31					26	27	28	29	30		
	MAY JUNE			JULY						AUGUST																	
S N	М	Т	W	Т	F	S	S	М	Т	W	Т	F	S	S	М	Т	W	Т	F	S	S	М	Т	W	Т	F	S
					1	2		1	2	3	4	5	6				1	2	3	4							1
3 4	4	5	6	7	8	9	7	8	9	10	11	12	13	5	6	7	8	9	10	11	2	3	4	5	6	7	8
10 1	11	12	13	14	15	16	14	15	16	17	18	19	20	12	13	14	15	16	17	18	9	10	11	12	13	14	15
17 1	18	19	20	21	22	23	21	22	23	24	25	26	27	19	20	21	22	23	24	25	16	17	18	19	20	21	22
24 2	25	26	27	28	29	30	28	29	30					26	27	28	29	30	31		23	24	25	26	27	28	29
31																					30	31					
	SEPTEMBER OCTOBER					NOVEMBER						DECEMBER															
S I	М	Т	W	Т	F	S	S	М	Т	W	Т	F	S	S	М	Т	W	Т	F	S	S	М	Т	W	Т	F	S
		1	2	3	4	5					1	2	3	1	2	3	4	5	6	7			1	2	3	4	5
6 5	7	8	9	10	11	12	4	5	6	7	8	9	10	8	9	10	11	12	13	14	6	7	8	9	10	11	12
13 1	14	15	16	17	18	19	11	12	13	14	15	16	17	15	16	17	18	19	20	21	13	14	15	16	17	18	19
20 2	21	22	23	24	25	26	18	19	20	21	22	23	24	22	23	24	25	26	27	28	20	21	22	23	24	25	26
27 2	28	29	30				25	26	27	28	29	30	31	29	30						27	28	29	30	31		

Arunachal Pradesh lo aipe alangka Arunachal Pradesh nang hu-renn

Arunachal Pradesh lo aipe alangka Arunachal Pradesh nang hu-renn

Arunachal Pradesh lo aipe alangka Arunachal Pradesh ma pra-ane-iga Arunachal Pradesh Nyida Lepa!

Arunachal Pradesh toh mai-mai ngoi haika Arunachal Pradesh lo aipe alangka Arunachal Pradesh toh mai-mai ngoi haika Arunachal Pradesh lo aipe alangka Arunachal Pradesh toh mai-mai ngoi haika Arunachal Pradesh lo aipe alangka Arunachal Pradesh toh mai-mai ngoi haika Arunachal Pradesh nang hu-renn Arunachal Pradesh toh mai-mai ngoi haika Arunachal Pradesh Nyida Lepa!

Arunachal Pradesh So Nyapa Atol. Arunachal Pradesh ma Pra-ane-iga Arunachal Pradesh ma Pra-ane-iga Arunachal Pradesh So Nyapa Atol. Arunachal Pradesh ma Pra-ane-iga Arunachal Pradesh ma Pra-ane

































acknowledgement

We, Femina Miss India sincerely thank the Government of Arunachal Pradesh & the people of the state for their invaluable support & cooperation towards the successful execution of this project.



www.arunachaltourism.com

Conceptualised & Produced by

Worldwide Media Private Limited with Department of Tourism, Govt. of Arunachal Pradesh

Special Thanks

Hon'ble Governor of Arunachal Pradesh Lt Gen Kaiwalya Trivikram Parnaik, PVSM, UYSM, YSM(Retd)

> Hon'ble Chief Minister, Govt, of Arunachal Pradesh Shri Pema Khandu

Hon'ble Deputy Chief Minister, Govt. of Arunachal Pradesh Shri Chowna Mein

Hon'ble Minister for Tourism, Govt, of Arunachal Pradesh Shri Pasang Dorjee Sona

Hon'ble MLA & Advisor to the Minister of Tourism, Govt, of Arunachal Pradesh Shri Mopi Mihu

> Secretary, Department of Tourism, Govt. of Arunachal Pradesh Shri Ranphoa Ngowa

Director, Department of Tourism, Govt. of Arunachal Pradesh Shri Manjunath R

Disclaimer

Copyright © 2025 Worldwide Media Private Limited

All intellectual property rights to the contents contained herein are exclusively owned by Worldwide Media Private Limited. Any unauthorized use, reproduction, or distribution of the contents contained herein is strictly prohibited and shall be punishable under applicable laws, including but not limited to copyright and intellectual property laws.

Featuring

Femina Miss India World 2023 - Nandini Gupta Femina Miss India World 2024 - Nikita Porwal

Femina Miss India 2023 - 1st Runner-up - Shreya Poonja

Femina Miss India 2023 - 2nd Runner-up - Strela Thounaojam Luwang

Femina Miss India 2024 - 1st Runner-up - Rekha Pandey Femina Miss India 2024 - 2nd Runner-up - Aayushi Dholakia Femina Miss India Arunachal Pradesh 2024 - Tadu Lunia

Designer & Accessories

Special thanks to India's renowned designers:

Abhishek Sharma, Akhl, DL Maya, Gauri & Nainika, Geisha Designs by Paras & Shalini, Harsh Vardhan Jala, Karleo, Kazri, Limeric, Mandira Wirk, Namrata Joshipura, Neeta Lulla, Nikita Mhaisalkar, Nirmooha, Pankaj & Nidhi, Pooja Rajpal Jaggi, Saisha Shinde, Samant Chauhan

Accessories:

Aulerth, Dishi's, House of Aynat, Isharya, Miss Jo, No Na Mé, Ruhheite, Vaidaan, Zen Vogue

Creative & Execution Team

Director of Photography - Ishan NJ Giri Cinematographer - Angad Bhatia Lead Stylist - Rishi Raj Hair & Make Up Artist - Ayesha Seth Line Production Team - Film Uttarakhand

Special Commendation

to our Femina Miss Indias for braving the freezing cold in high fashion designer ensembles & executing this project so courageously.